SR 167 Master Plan
Planning and Environmental Linkages Study

Attachment A, Appendix B. Maps of Environmental Resources with Final Study Recommendations

Final Study

JUNE 2023







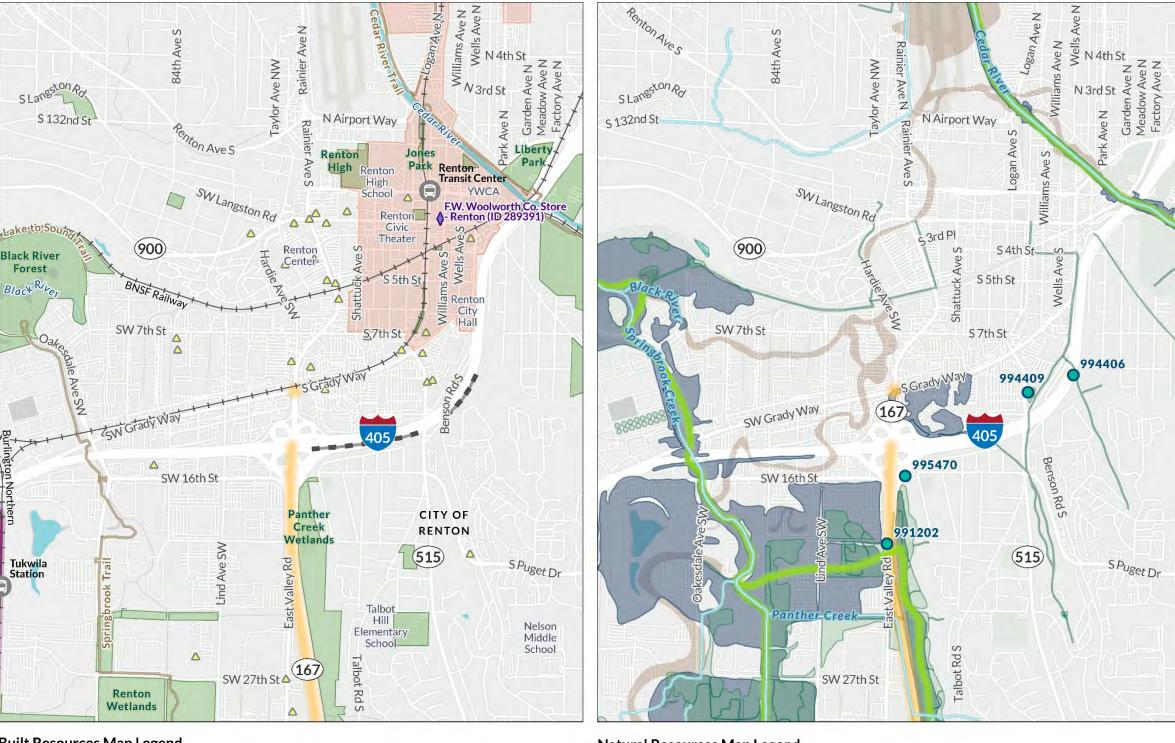


Prepared by:
Washington State Department of Transportation

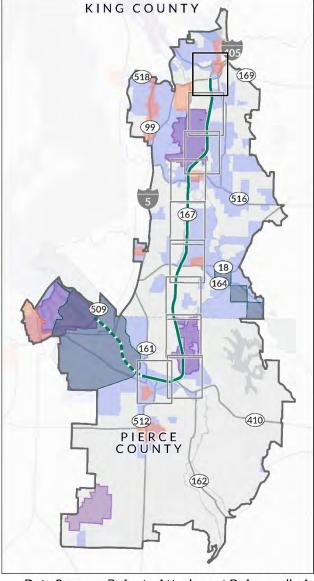


Natural Environment Resources Map

Environmental Resources and Locations of Select Projects in the **Final Study Recommendations** SR 167 Master Plan PEL Study Appendix B of Attachment A Page 1 of 10







Data Sources: Refer to Attachment B, Appendix A.

Built Resources Map Legend

- Resource Listed in **NRHP**
- Historic Bridge
- **Transit Center**
- Storage Tank or State Cleanup Site
- RCRA Corrective **Action Site**
- NPL Superfund Site
- **Existing Noise Wall** Trail
- +++ Railroad Sounder and Amtrak Route
- Recommendation Park, Open Space, or **Recreation Area**
 - Center Manufacturing

Final Study

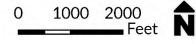
Regional Growth

Industrial Center

Natural Resources Map Legend

- **WSDOT Injunction Barrier** Stream
- **ESA Critical Habitat**
- ····· Seismogenic Fault Line

- Wetland
- Special Flood Hazard Area (SFHA)
- Area with High Liqeufaction Susceptibility
- **Final Study Recommendation**

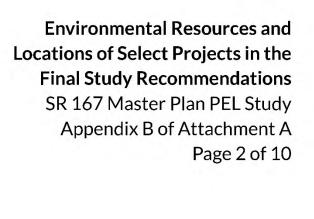


Sounder and Amtrak

Route

Industrial Center

Natural Environment Resources Map



Manufacturing

Equity Priority

Area

Tribal Land

Industrial Center

Locator Map Legend

---- Future SR 167

Center

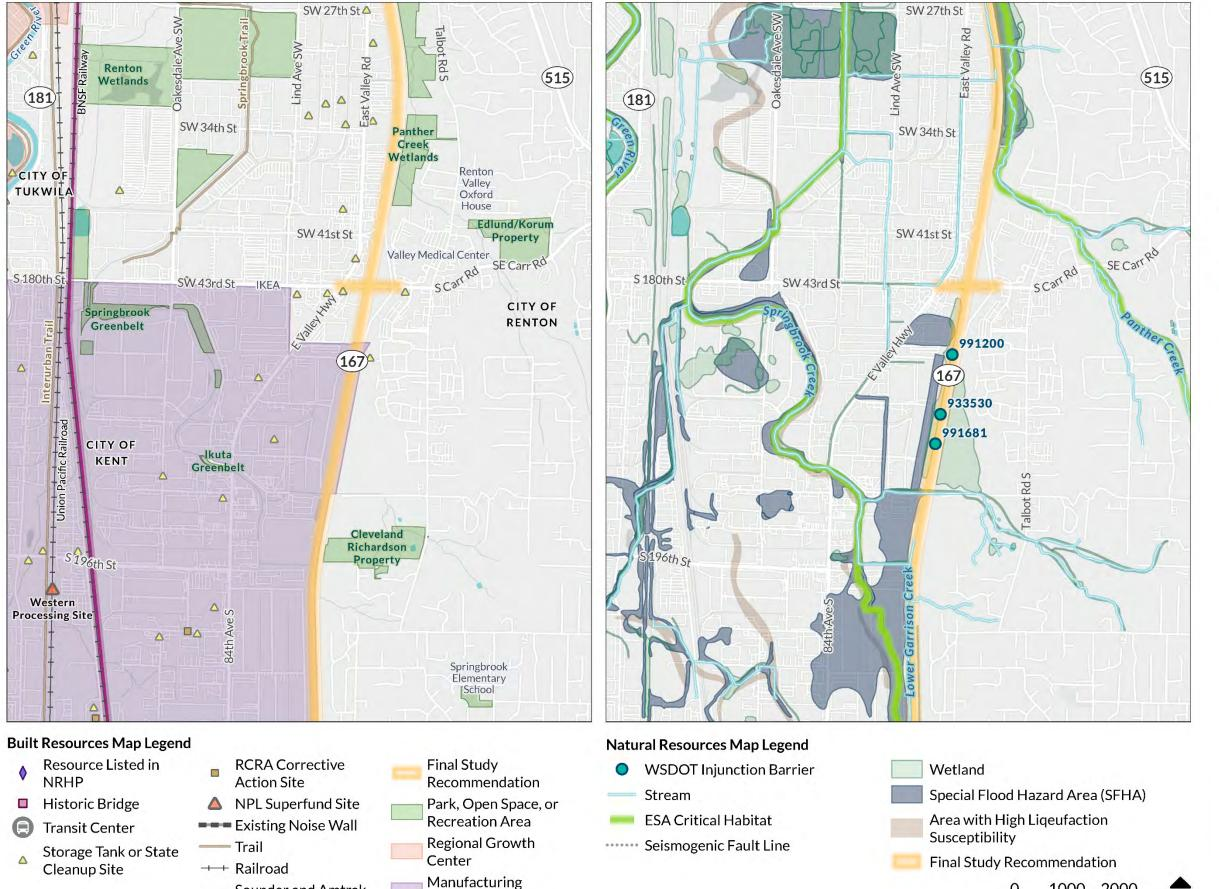
Study Area

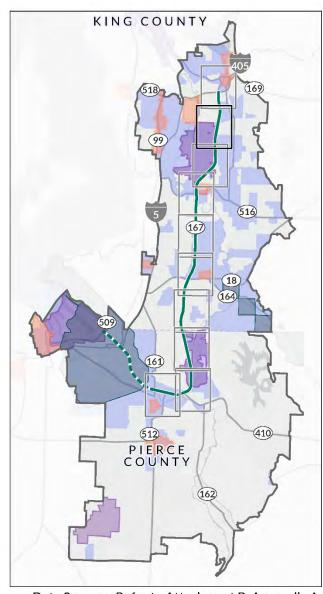
Regional Growth

SR 167

1000 2000

Feet N

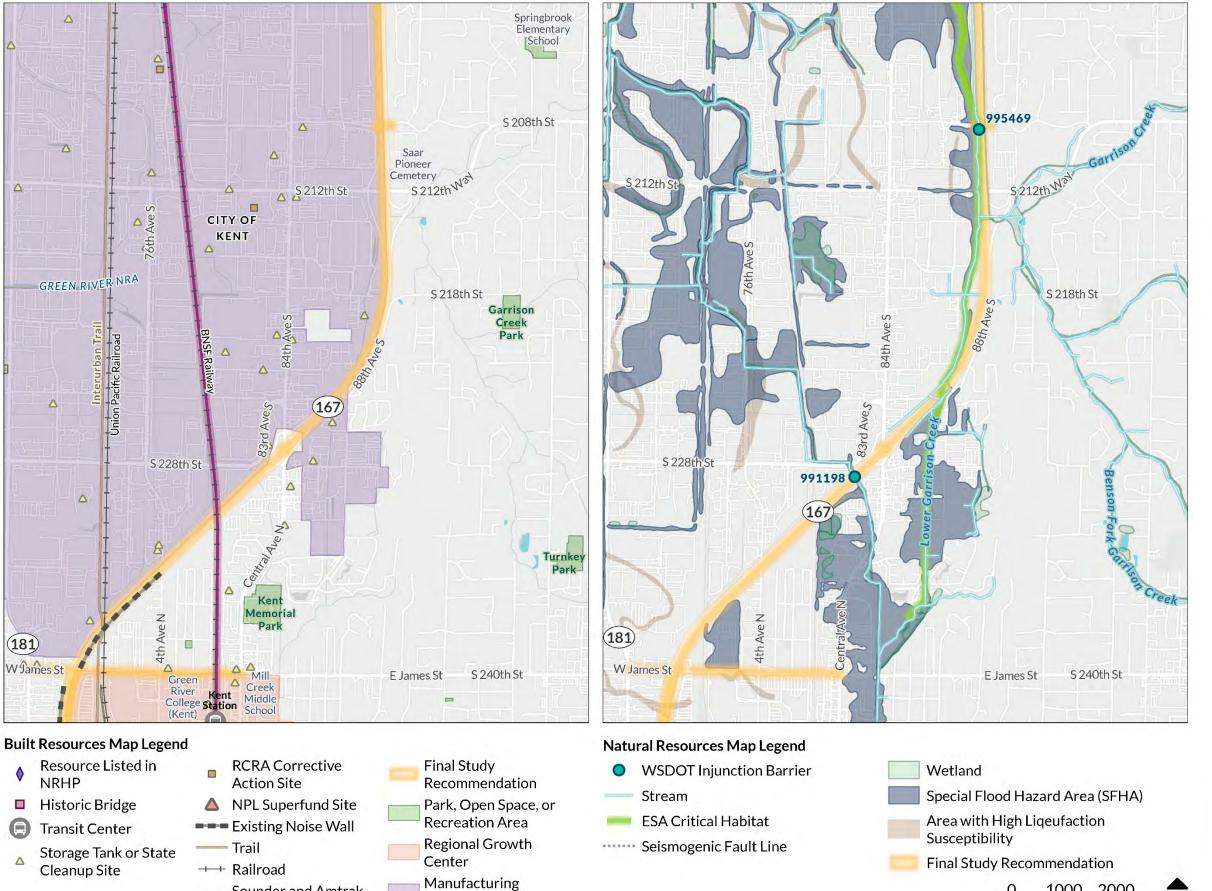




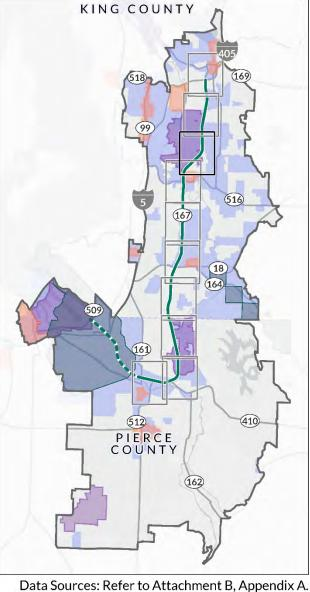
Data Sources: Refer to Attachment B, Appendix A.

Natural Environment Resources Map

Environmental Resources and Locations of Select Projects in the **Final Study Recommendations** SR 167 Master Plan PEL Study Appendix B of Attachment A Page 3 of 10







Sounder and Amtrak

Route

Industrial Center

1000 2000 Feet N

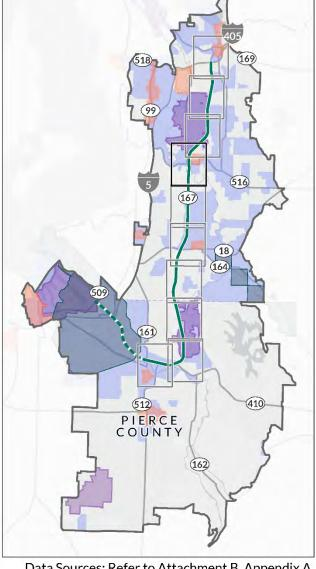
Natural Environment Resources Map



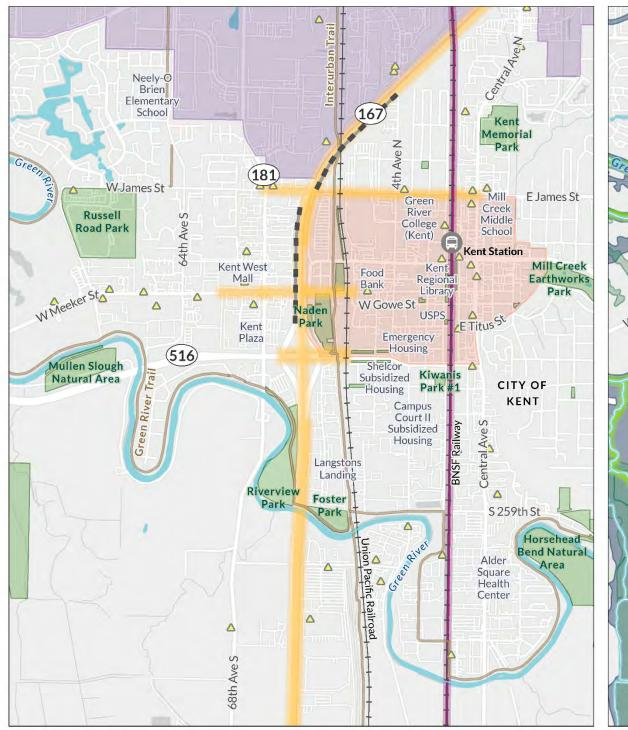
Environmental Resources and Locations of Select Projects in the **Final Study Recommendations** SR 167 Master Plan PEL Study Appendix B of Attachment A Page 4 of 10

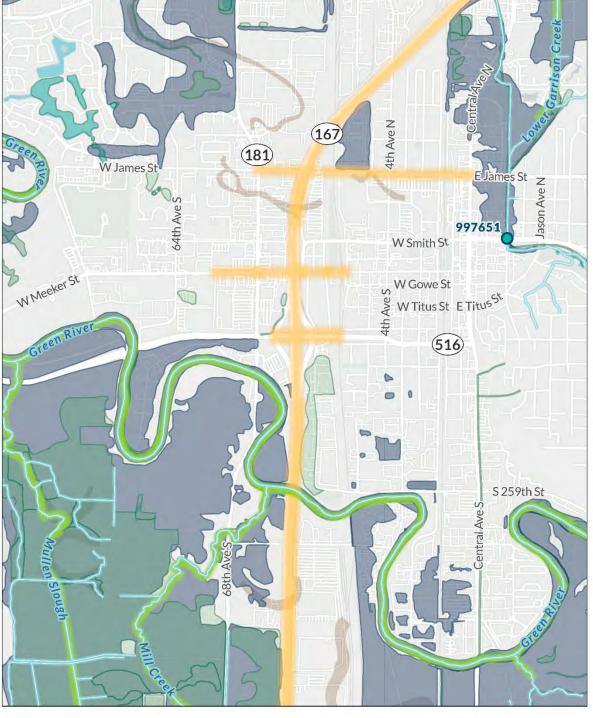


KING COUNTY



Data Sources: Refer to Attachment B, Appendix A.





Built Resources Map Legend

- Resource Listed in **NRHP**
- Historic Bridge
- **Transit Center**
- Storage Tank or State Cleanup Site
- **RCRA Corrective Action Site**
- NPL Superfund Site **Existing Noise Wall** - Trail
- +++ Railroad Sounder and Amtrak Route
- - Park, Open Space, or Recreation Area Center
 - Regional Growth Manufacturing **Industrial Center**

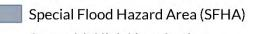
Final Study

Recommendation

Natural Resources Map Legend

- **WSDOT Injunction Barrier** Stream
- **ESA Critical Habitat**
- ····· Seismogenic Fault Line

Wetland



- Area with High Liqeufaction Susceptibility
- **Final Study Recommendation**



Natural Environment Resources Map

Environmental Resources and Locations of Select Projects in the Final Study Recommendations SR 167 Master Plan PEL Study Appendix B of Attachment A Page 5 of 10

> Manufacturing Industrial Center

Equity Priority

Tribal Land

Area

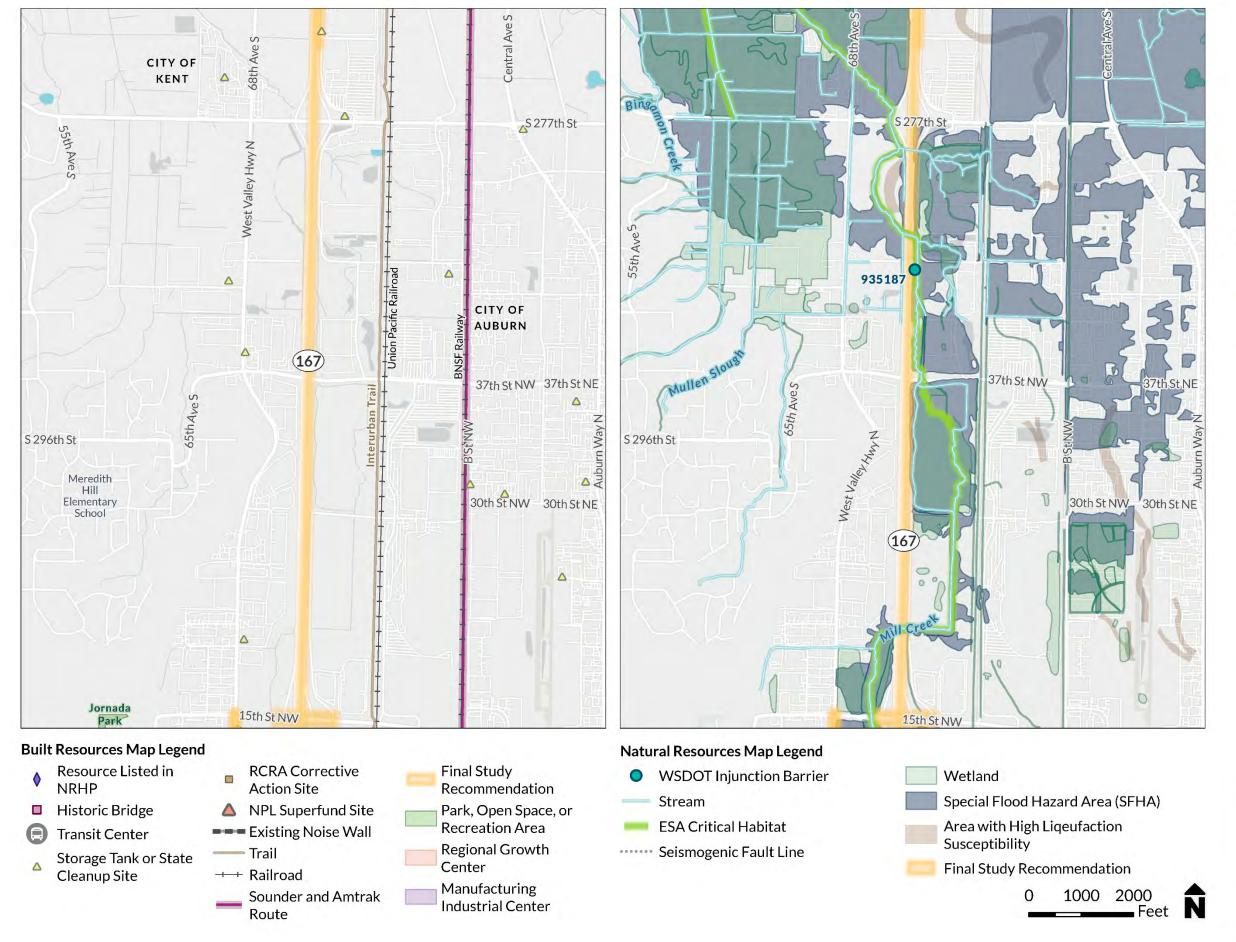
Locator Map Legend
SR 167

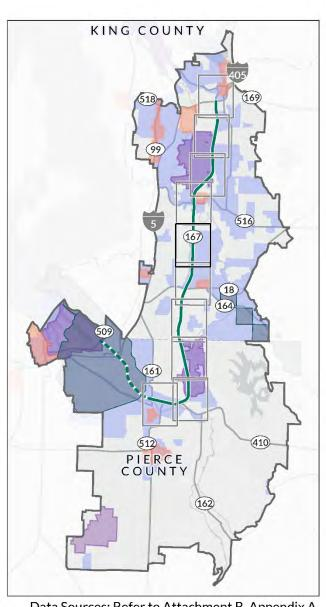
---- Future SR 167

Center

Study Area

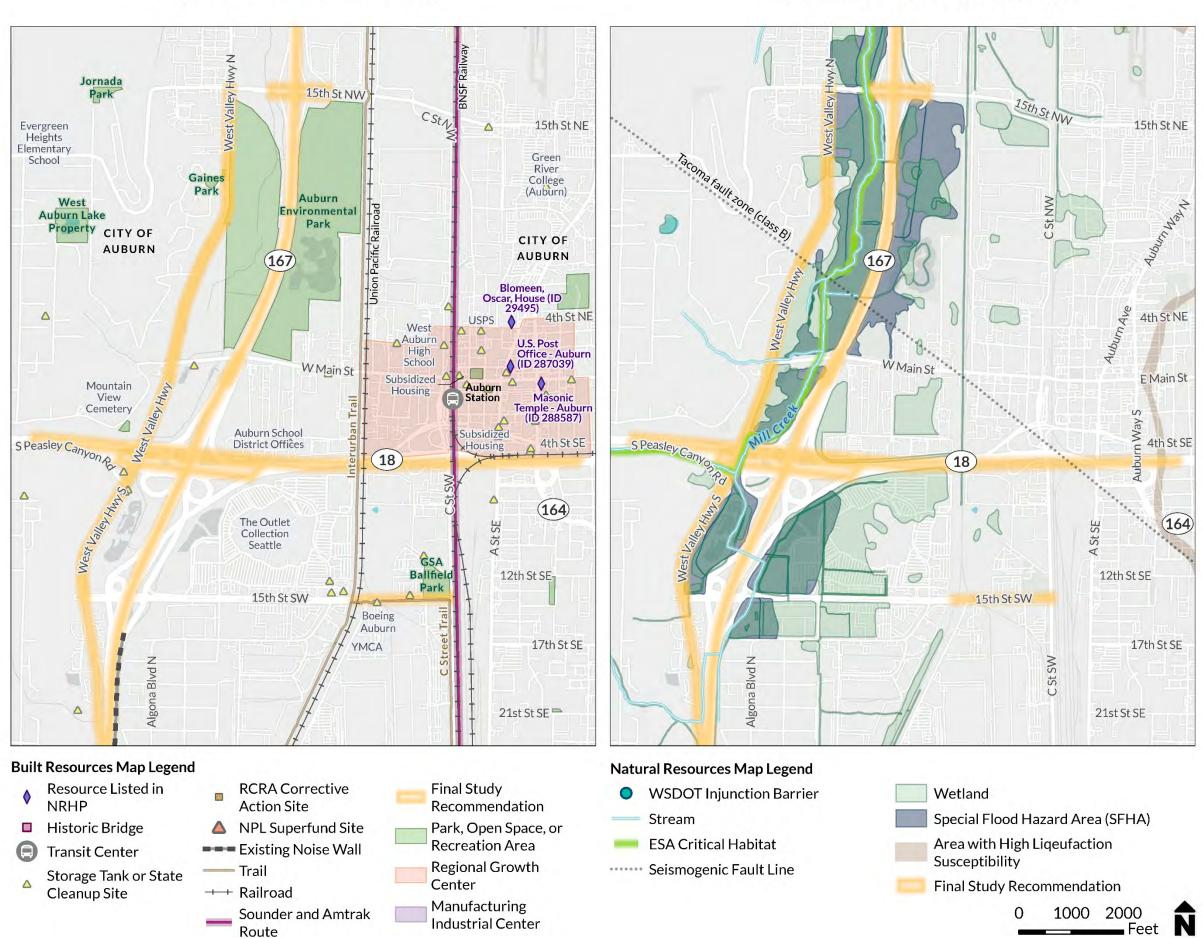
Regional Growth





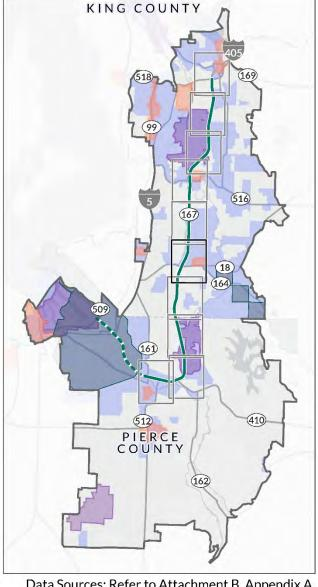
Data Sources: Refer to Attachment B, Appendix A.

Natural Environment Resources Map



Environmental Resources and Locations of Select Projects in the **Final Study Recommendations** SR 167 Master Plan PEL Study Appendix B of Attachment A Page 6 of 10

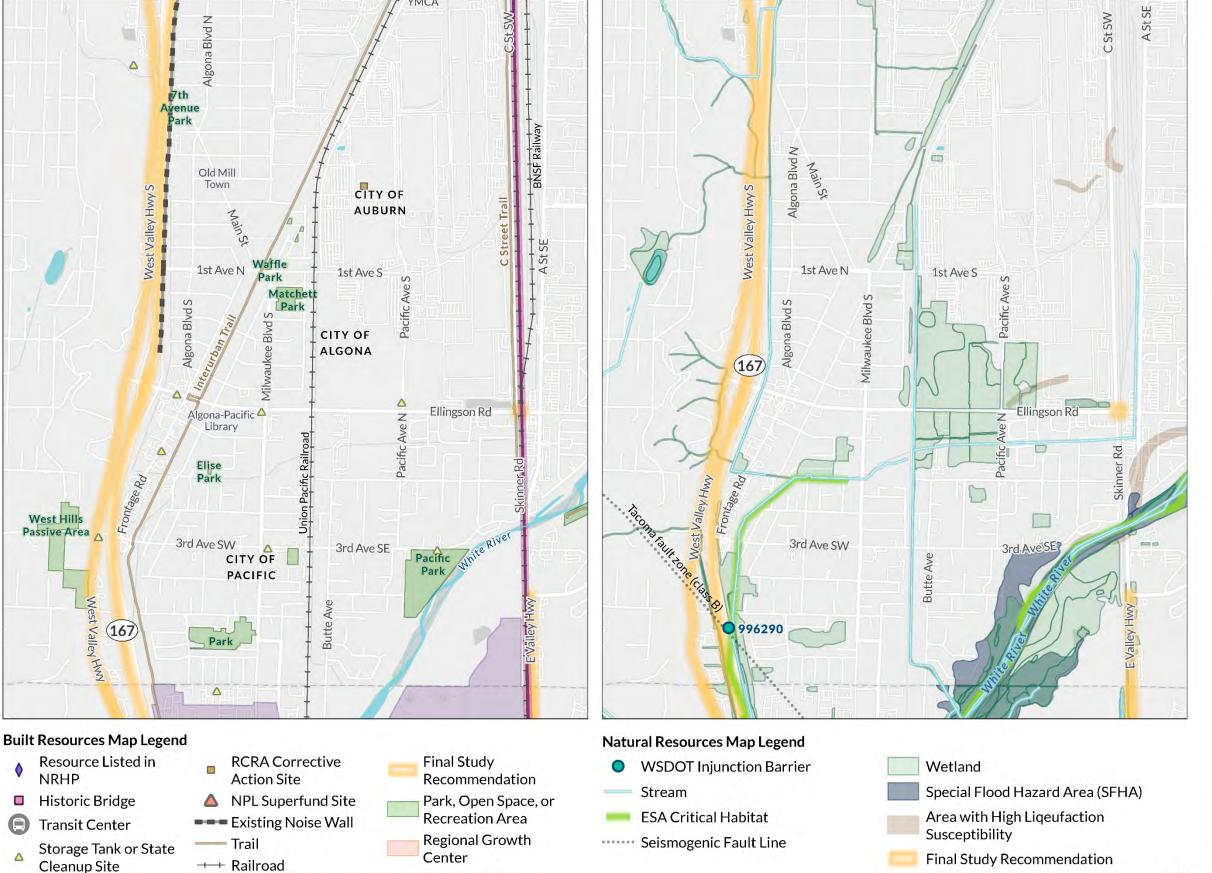




Data Sources: Refer to Attachment B, Appendix A.

Natural Environment Resources Map

Environmental Resources and Locations of Select Projects in the **Final Study Recommendations** SR 167 Master Plan PEL Study Appendix B of Attachment A Page 7 of 10

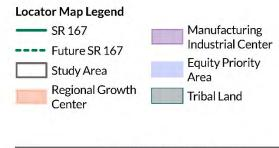


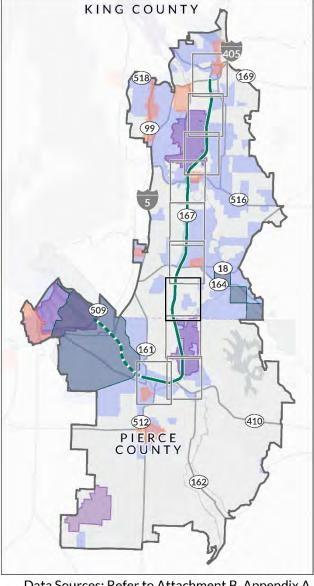
Manufacturing

Industrial Center

Sounder and Amtrak

Route

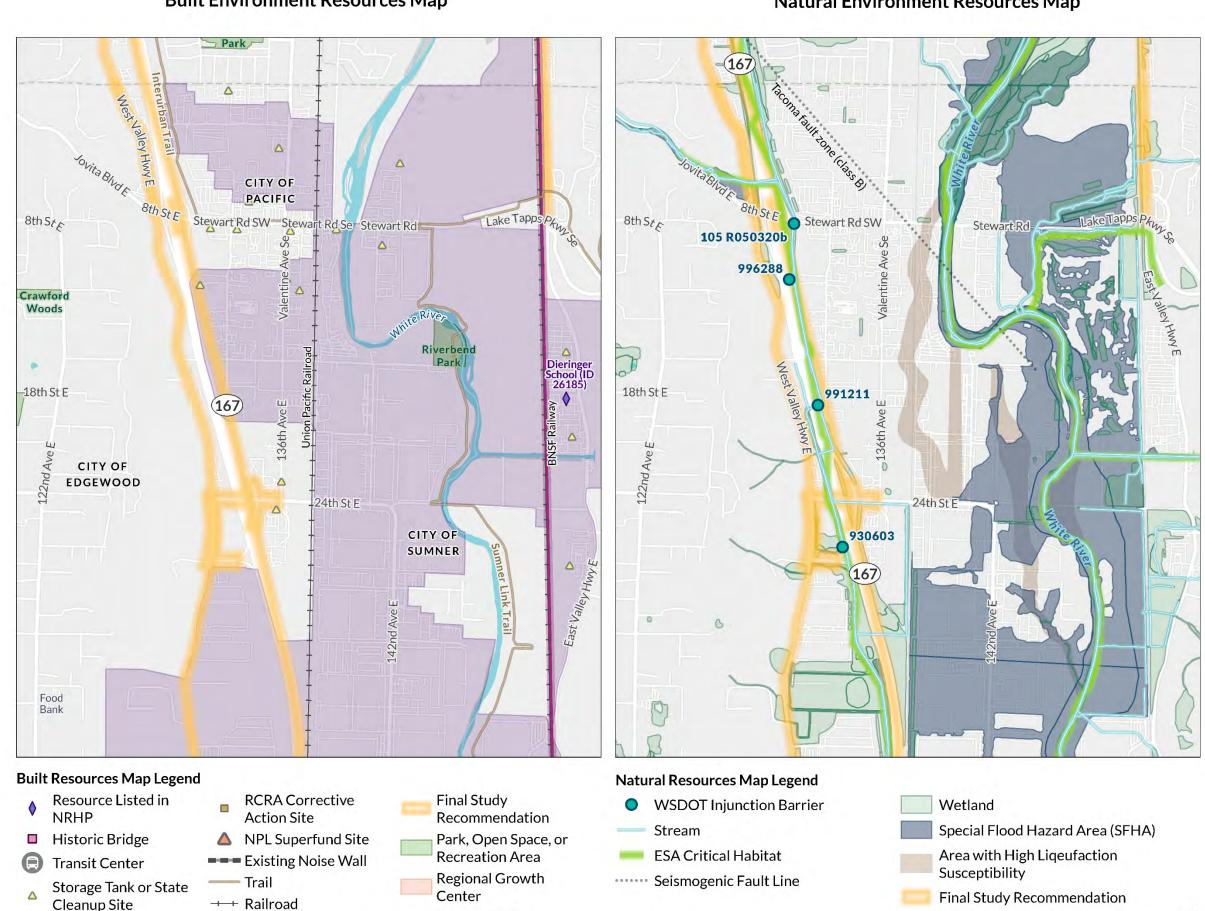




Data Sources: Refer to Attachment B, Appendix A.

000 Feet **N**

Natural Environment Resources Map



Manufacturing

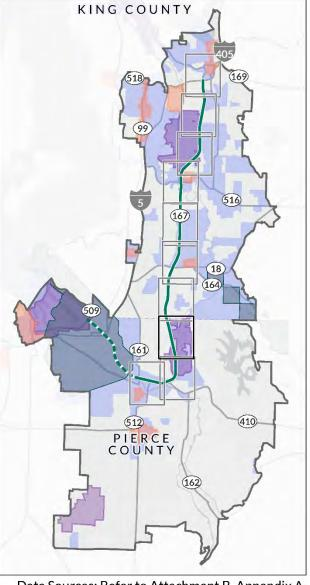
Industrial Center

Sounder and Amtrak

Route

Environmental Resources and Locations of Select Projects in the **Final Study Recommendations** SR 167 Master Plan PEL Study Appendix B of Attachment A Page 8 of 10



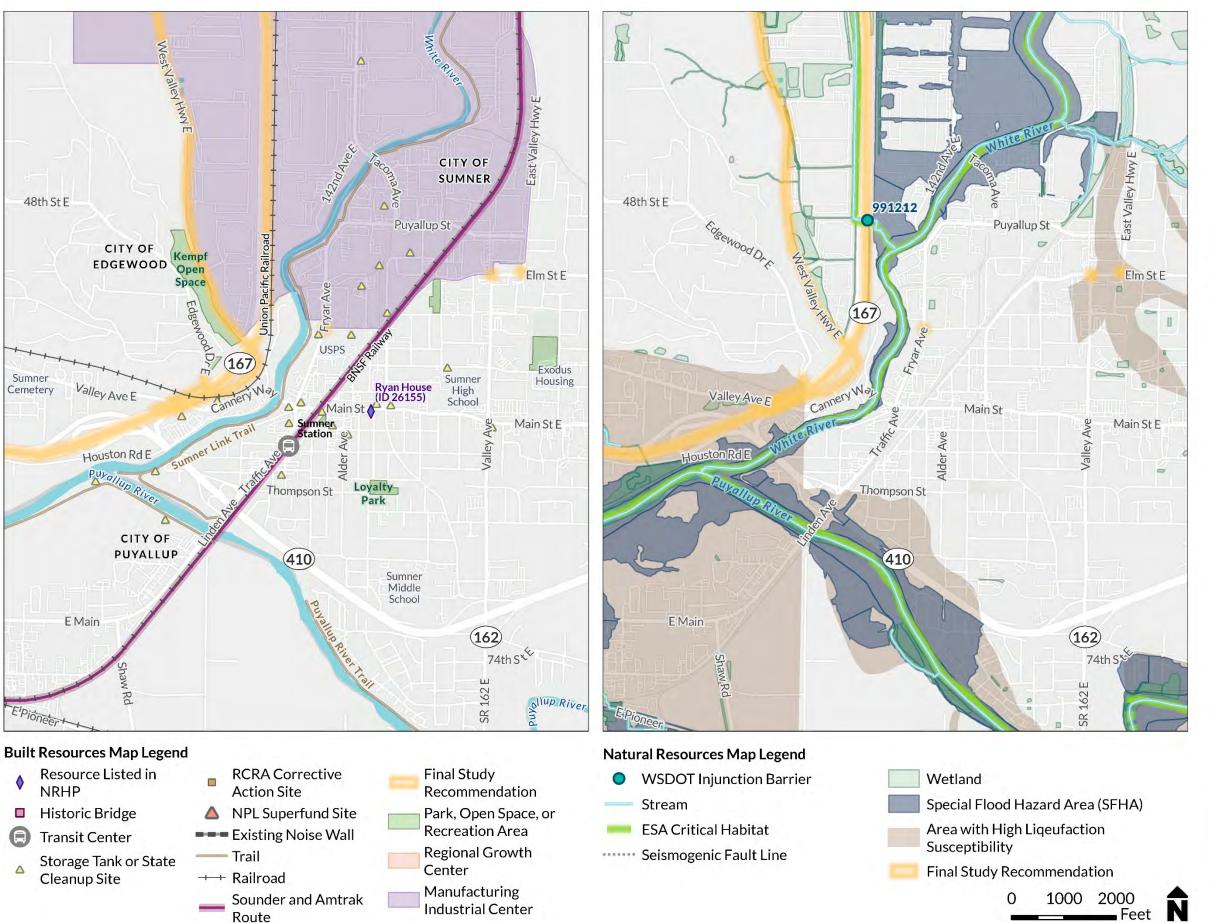


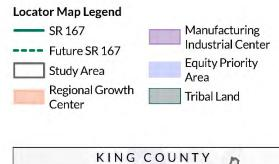
Data Sources: Refer to Attachment B, Appendix A.

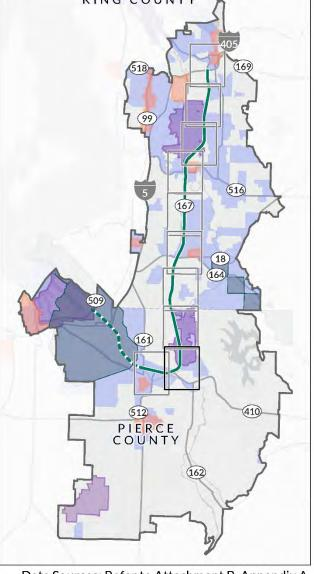
2000 **N**

Natural Environment Resources Map

Environmental Resources and Locations of Select Projects in the Final Study Recommendations SR 167 Master Plan PEL Study Appendix B of Attachment A Page 9 of 10



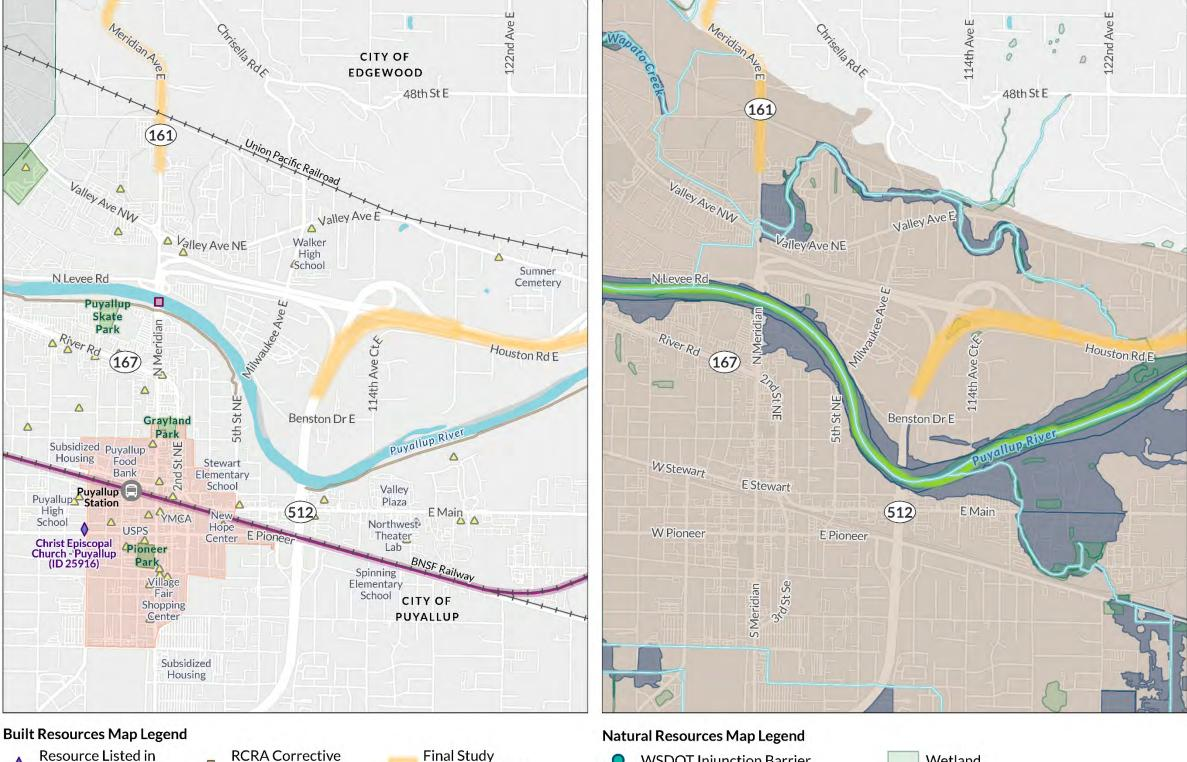




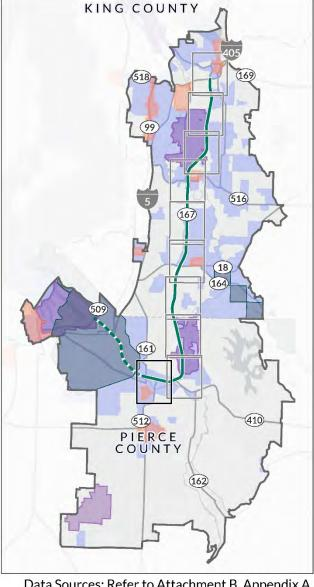
Data Sources: Refer to Attachment B, Appendix A.

Natural Environment Resources Map

Environmental Resources and Locations of Select Projects in the **Final Study Recommendations** SR 167 Master Plan PEL Study Appendix B of Attachment A Page 10 of 10

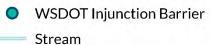






Data Sources: Refer to Attachment B, Appendix A.

- Resource Listed in **NRHP**
- Historic Bridge
- **Transit Center**
- Storage Tank or State Cleanup Site
- RCRA Corrective **Action Site**
- NPL Superfund Site **Existing Noise Wall**
- Trail
- +++ Railroad Sounder and Amtrak Route
- Recommendation
 - Park, Open Space, or Recreation Area Regional Growth
 - Center Manufacturing **Industrial Center**



- **ESA Critical Habitat**
- ····· Seismogenic Fault Line



